## International Cartographic Association Association Cartographique Internationale



Joint symposium, Orleans

## **CLOSING CEREMONY**



## ORLEANS

30 June -1 July 2011

## Maps for the future: children, education and internet

International Cartographic Association WorkShop

Participating ICA Commissions and Working Group:

- Education and Training
- Maps and the Internet
- Cartography and Children
- Planetary Cartography
- Cartography for Early Warning and Crisis Management









DAY 1













The opening session: William Cartwright, László Zentai, Jean-Marc Zaninetti






The opening session: William Cartwright, ICA President

































Session 2, chaired by Annabelle Mas







Rex Cammack: Internet Mapping Education: Curriculum Technology and Creativity





Georg Gartner, Haosheng Huang, Manuela Schmidt.
Comparison of Spatial Knowledge Acquisition in the Context of GPS-Based Pedestrian
Navigation





Carla Cristina Reinaldo Gimenes de So Gimenez, Mariane Inclusive Education in Geography: Municipal Atlas and the Group of Tactile Maps in **UNESP Ourinhos** 

Gomes Flaire Jordão, Cristiano


















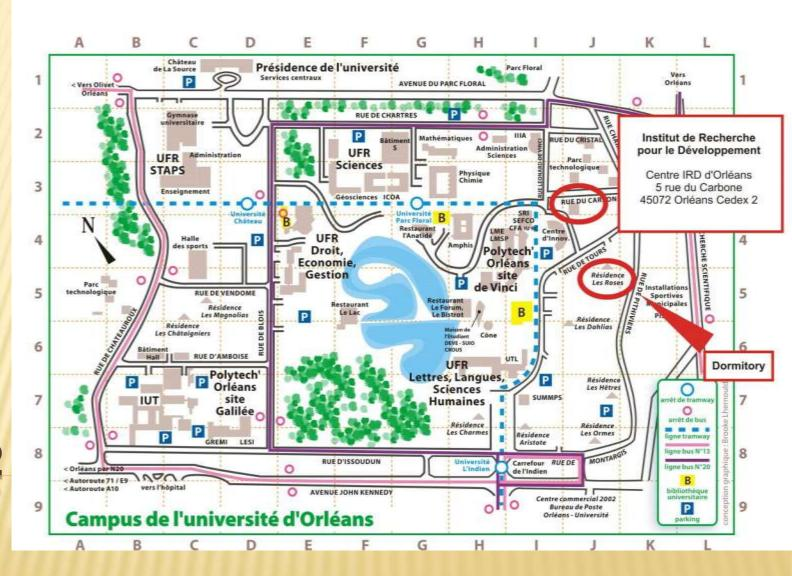













## DAY 2






Keynote speeches 2: Georg Gartner: Mobile Internet Cartography








































Modelling ed Ecosystem Services








## MANY THANKS FOR THE LOCAL ORGANIZERS

Annabelle Boffet Mas
Josée Bouyer
Guillaume Giroir
Virginie Lancelot
Matthieu Lee
Philippe Quodverte
Vanda Turczi

Laboratory CEDETE, University of Orléans



Philippe



Vanda



Matthieu



Guillaume





Annabelle





